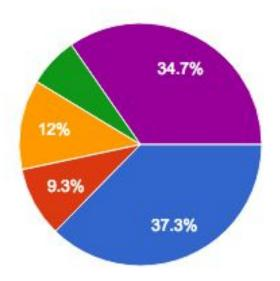
# Helper Depot Pedestrian Corridor Project

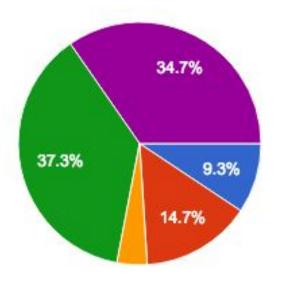
Survey No. 1 Results

### How do you currently utilize the project area grounds?



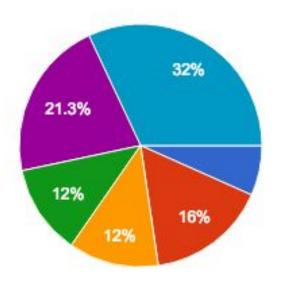


#### How often do you currently utilize the corridor project area?





How long have you lived in Helper

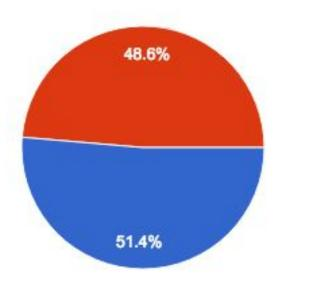




## What is the largest detractor for utilization of the proposed pedestrian corridor area?

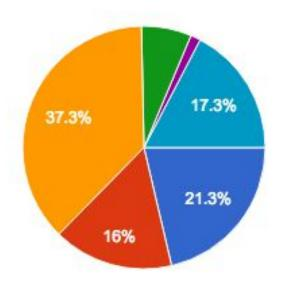
- 1. Union Pacific
- 2. Adequate Funding
- 3. Poor Maintenance
- 4. No Paving

### Do you utilize vehicle parking within the project area?



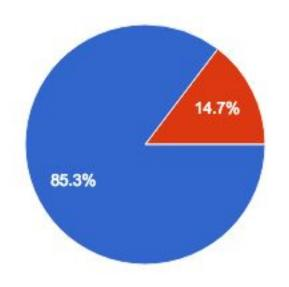


#### What would make the pedestrian corridor more inviting?



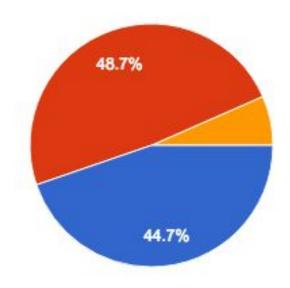
A congruent theme for the space
Increased pedestrian safety
Additional public spaces (plaza's)
Wayfinding signage
Less noise
Improved parking

# Do you support integration of alternative transportation (i.e. bicycle lanes) into the pedestrian corridor?



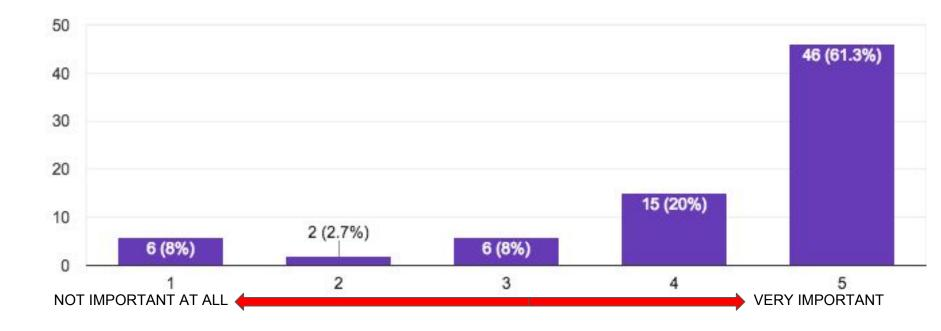


### What is your ultimate goal for the pedestrian corridor space? Please select one





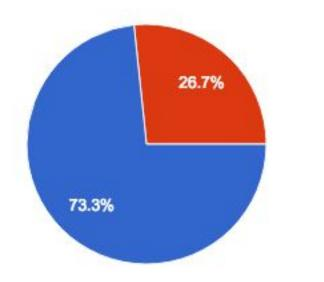
# How important do you feel it is to connect Main Street to the pedestrian corridor?



What do you feel could be provided in the pedestrian corridor area to encourage visitors to walk to downtown from the train depot?

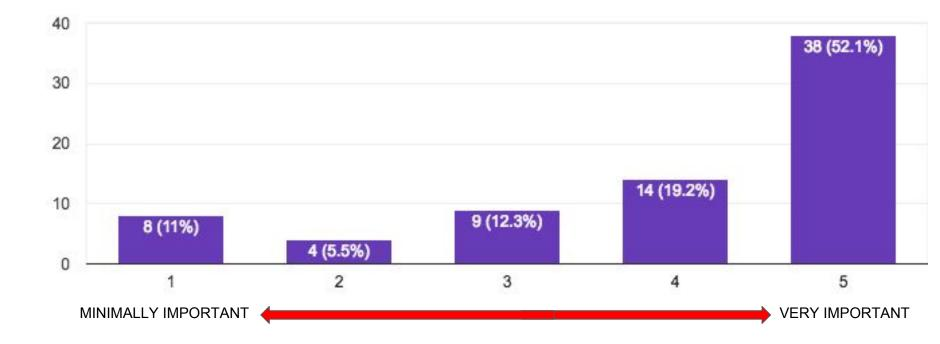
- 1. Signage
- 2. Site Amenities
- 3. Paved Walkways
- 4. Improved Site Lighting

#### Do you support parking within the pedestrian corridor area?





If vehicular travel was permitted within the project area, on a scale of one to five, how important is it to provide a formal roadway and delineated parking?



# Within the project area, which of the below issues are negatively affecting the corridor?

